St Peter's Conservation Area

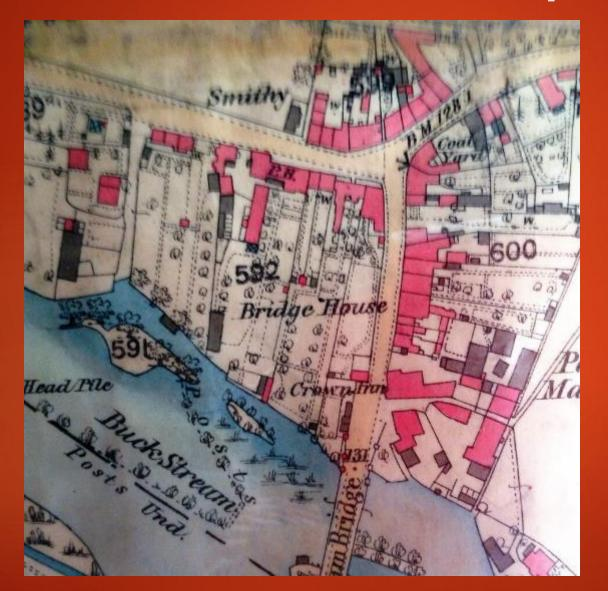


TRACING THE HISTORY

Looking back at Historical maps



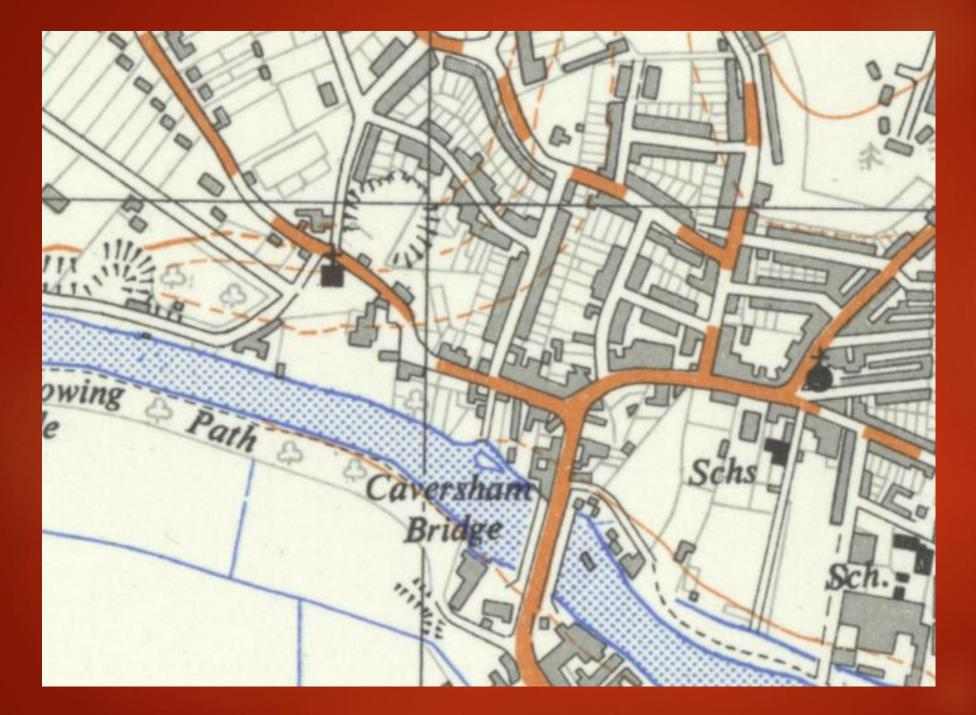
Historical maps





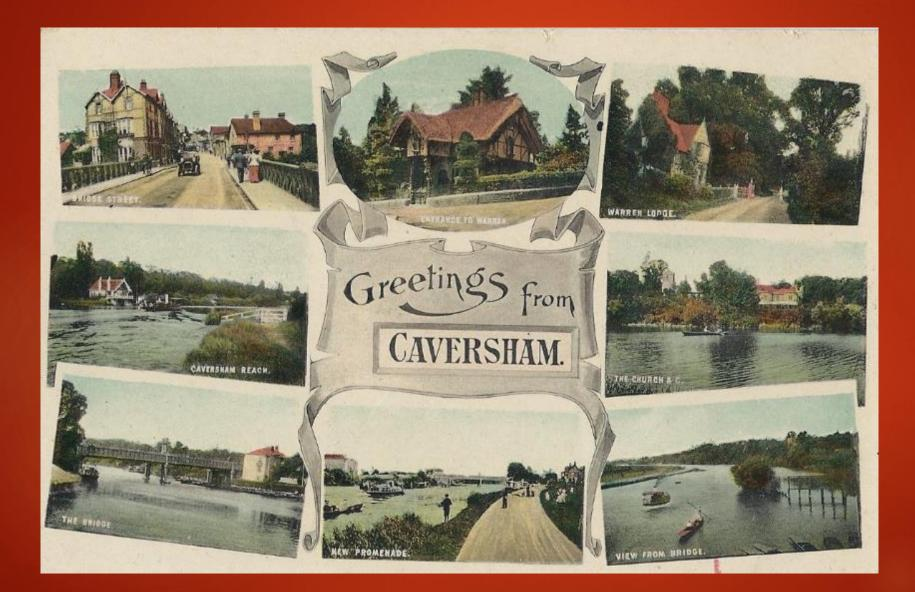
-







1937 – 1961

And the wealth of old photos which tell the story





St Peter's Hill and the 'snicket'





Church Road





Church Road Entrance to the Warren and footpath to Church






The wooden tower before 1857

St Peter's Church








Caversham Court Gardens

Gates and entrance before demolition in 1933



Caversham Court Gardens, Reading




Church Road






1910 Memorial for Edward VII and Proclamation of George V

Church Road











Mustering of the Oxfordshire Yeomanry

View from the Griffin - 1914





ca 1895


Church Road







Church Street



1911-coronation George V



1887 Queen Victoria's Golden Jubilee

Bridge Street



ca 1905



Thames Valley Hotel Built 1891

Bridge Street



Bridge Street 1911 – Coronation Day








The end of the old bridge, 1868




1. REBUILDING CAVERSHAM BRIDGE 1861






1926 Caversham Bridge completed





Views of the Conservation Area



And from the Conservation Area

... all part of the special character

Building up a description of the history of the area and the buildings in it

Do you have detailed information to add?

Please complete the questionnaire.

Email: - <u>StPeterCA@cadra.org.uk</u> (find this address on the webpage)